Geochemical Quality Assessment of Limestone of the Kanawa Member of Pindiga Formation exposed at Ashaka Quarry, Gongola Basin, NE Nigeria

¹Y. B. Mohammed, ¹A. K. Gazali and ²H. S. Naibi

Department of Geology, University of Maiduguri, Maiduguri, Nigeria Department of Geology and Mining, Ibrahim Babangida University Lapai, Lapai, Nigeria 2. Corresponding author: batayakubu69@gmail.com

Abstract

The limestone of the Kanawa Member of Pindiga Formation from the Gongola Basin within the Upper Cretaceous Series form part of the limestone deposit of Ashaka Quarry which is characterized by occurrence of several sedimentary successions. The study is based on the geochemical composition of 8 samples obtained from the mining site. Geochemical analysis shows that calcium oxide (CaO) has the highest concentration with an average value of 78.67%, followed by silica which has10.40%, the least is Na₂O which relatively has 0.0%. MgO has low values indicating that the calcite is principally the dominant carbonate. Limestone Saturation Factor (L.S.F), Alumina Ratio (A.R), and Silica Ratio (SR) values are relatively suitable for the manufacture of Portland cement. Fe₂O₃ which has an average value of 3.23% indicates low oxidizing conditions and that pH of the water was not favourable for formation of Iron (III) oxide. Low alumina (Al₂O₃) probably reflects low energy environment. It can be concluded that, the limestone samples collected and analyzed geochemical investigation are suitable to good for Portland cement manufacturing.

Keywords: Geochemical Quality, Limestone, Kanawa Member, Ashaka Quarry and Gongola Basin

Date of Submission: 01-04-2023 Date of Acceptance: 11-04-2023

Introduction

Limestones are one of the most important of all the sedimentary rocks. Limestones are composed mostly of the calcite {(CaCO₃), Nouraddine Bouazza et al., 2016}. They may also contain some other carbonate minerals and several non- carbonate impurities. Limestones are the raw materials widely used, although the limestone is the first raw materials for cement making industry where chemical properties are important. Portland cement is produced by calcining finely ground raw meal consisting of a mixture of about 75% limestone and 25% clay, at about 1450°C in a rotary kiln to form a calcium silicate clinker which is then ground and mixed with a small amount of gypsum which acts as a setting retardant. The compositional chemistry of cement depends largely on geochemistry of its raw materials i.e. limestone. Approximately 75% of the cement raw materials consist of lime (CaO) – bearing material (Lea, 1970). The Nigerian cement industry is a major player in the development of the country because growing needs for cementing products for the construction of buildings and communication infrastructures are considerable. Limestone investigation was conceded out of purpose, its chemical composition to determine its quality for the manufacture of cement. Portland cement clinker is a hydraulic mineral which must be composed of at least two- thirds by mass of calcium silicate [(CaO)₃. SiO₂], [(CaO)₂. SiO₂], containing the remaining part iron oxide (Fe₂O₃), aluminium oxide (Al₂O₃) and other oxides.

The mass ratio (CaO)/(SiO₂) should not be less than two according to (Nouraddine Bouazza et al., 2016). Magnesium oxide (MgO) must not exceed 5% by mass. Evaluation of limestone deposits for cement manufacturing involves study of geological setting and determination of the physical, mechanical, mineralogical and chemical properties of the stone.

Geology

The study area is a limestone quarry of the cement plant in Ashaka, Gongola Basin in Gombe State and belongs to the Kanawa Member of Pindiga Formation, located within the "Dumbulwa Bage High" of Zaborski et al., (1997). Regionally, the geology of the study area falls within the Benue Trough which is linear stretch of sedimentary basin trending NE-SE direction. It stretches from Niger-Delta around Onitsha through Makurdi following the course River Benue up to Gombe and Yola areas (Kogbe, 1976). The trough is flank to the west

DOI: 10.9790/0990-1102014248 www.iosrjournals.org 42 | Page and east by basement complex bounded on the SW and SE respectively by the Benue and Calabar flank. In the north, it is separated from Chad Basin by Zambuk ridge.

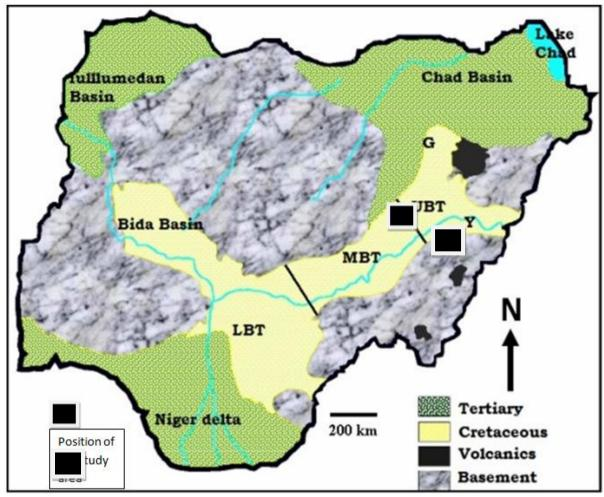


Figure 1: Geological map of Nigeria showing the location of the study area (After Obaje et al., 1999)

The Upper Benue Trough which is the North eastern "Y" shaped part of the basin, is subdivided into three groups, the Yola Garau branch trending **WNW-ESE**, the Gongola branch and Muri Lamurde domain trending N55°E, the Middle Benue Trough and found in the SW. The Benue Trough is occupied by the Upper Cretaceous sediments of 600m thick; the sediments range from Albian to Maastrichtian. The sediments are folded predominantly **NE-SW** axis and faults also exist. The origin and tectonic history of the trough is associated with breakup of Africa and America plates and the formations of south Atlantic (Benkhelil, 1989; Freeth, 1990). The Upper Benue Trough comprises the area extending from Bashar- Mutum Biyu line in the south to as far as the "Dumbulwa Bage High" of Zaborski *et al.* (1997) in the north. The "Dumbulwa Bage High" is an anticlinal structure that separates the Gongola Basin from the Bornu Basin. An early study of the Upper Benue Trough and the southern Chad Basin was carried out by numerous researchers such as (Falconer, 1911; Jones, 1932; Raeburn and Jones, 1934; and Barber *et al.*, 1954). Carter *et al.* (1963) undertook a regional study covered by Geological Survey of Nigeria 1:250,000 Series Map Sheets 25 (Potiskum), 36 (Gombe) and 47 (Lau), and provided the basis for all later works. The Upper Benue Trough has become known and has been remapped by several researchers (e.g. Aliix, 1983; Benkhelil, 1985, 1986, 1988; Popoff, 1988; Guiraud, 1989, 1991, 1993 and Zaborski *et al.*, 1997) and documented its structural framework.

The Cretaceous succession in the Upper Benue Trough comprises of Early Cretaceous succession. Late Cretaceous thermo- tectonic sag condition prevailed, while sedimentation processes was strongly influenced by transgressive- regression phase. The Upper Cretaceous may be divisible into discrete pre- Santonian and Campano- Maastrichtian parts; the Latter was deposited during a renewed phase of rifting (Zaborski *et al.*, 1997). The Upper Benue Trough includes an E-W trending Yola arm and an N-S trending Gongola Basin. The continental Bima Group comprises of the oldest sediments in the Upper Benue Trough which directly overlie the crystalline basement rocks. Principally, the reference section is to the south in Lamurde Anticline, where

Carter *et al.* (1963) and Allix (1983) gave the description of the sequences exposed and recognized a three subdivision. Further description of the Bima Group was also presented by Popoff *et al.* (1986), but comprehensive description of the Bima Group was done by Guiraud (1990a; and 1990b) into three as:

- ---- the "Upper Bima Sandstone" ("B³"), fairly arenaceous relatively mature, fine to coarse- grained sandstone with planar, convolute, and overturned cross- beds.
- ---- the "Middle Bima Sandstone" ("B²"), widely distributed, trough and tabular cross- bedding characterizes the sandstones, while clays and palaeosols also occur in the loos of individual cycles with overall thickness in some beds from 100m to 500m (Zaborski, 1998).
- ---- the "Lower Bima Sandstone" ("B¹"), highly variable with an overall thickness of 0 to over 1500m, lacustrine deposits with interbedded clays, fine- grained sandstones and calcareous sandstones. The name "Yolde Formation" was first proposed by Carter *et al.* (1963) for "transition beds" recognized earlier by Falconer (1911) between the Bima Group and Pindiga Formation. A type section was recognized in the Yolde Stream, western part of Yola arm. Zaborski *et al.* (1998) reported that the Yolde Formation gives rise to a subdued topography often with a sparse vegetation cover. The formation has feldspathic sandstones mostly coarse- grained and cross- bedded and grey mudstones. Bioturbations (Planolites) is common towards the top while groove marks are present on some beds (Zaborski *et al.*, 1997). The Pindiga Formation makes up the greater part of the Upper Cretaceous deposits in the Upper Benue Trough. Carter *et al.* (1963) referred age-equivalent beds in Gongola Basin to the "Gongila Formation" which is made up of a lower limestone- shale member and an upper sandstone- shale member, and to the "Fika Shales" for the overlying argillaceous beds. Zaborski *et al.* (1997) have characteristically described the Pindiga Formation to be best understood as consisting five members;
- ---- above, Fika Member, being the equivalent of the "Fika Shales" of Carter *et al.* (1963) and upper, shaly part of the Pindiga Formation.
- ---- the Dumbulwa Member, being probable equivalent of the upper, sandstone- shale member of the "Gongila Formation" of Carter *et al.* (1963).
- ---- the Deba Fulani Member, a previously unrecognized unit.
- ---- the Gulani Member, being the "Gulani Sandstone" of Carter et al. (1963).
- ----- below, the Kanawa Member, being the "Kanawa Formation" of Thompson (1958) and the lower, shale-limestone members of the "Pindiga Formation" and "Gongila Formation" of Carter *et al.* (1963). The Gombe Sandstone is restricted to the western part of the Gongola Basin. It weathers to produce a ferruginous capping. There is a marked angular unconformity between the Gombe and the Kerri- Kerri Formation. Passing upward, the sandstone beds become more persistent and make up the greater part of what is here termed the "bedded facies". Post- Cretaceous rocks of the Gongola Basin are concealed to the west by the Kerri- Kerri Formation and to the extreme east by the Biu Plateau Basalts (Zaborski *et al.*, 1997). It consists of coarse grained arkosic sands and grits with interbeds of sandy gravel, minor clays, silts and fine- grained members also occur (Thompson, 1958).

The Upper Benue Trough includes an E-W trending Yola arm and N-S trending Gongola arm. A series of N-S to NNE-SSW trending faults controls the trends of the Gongola Basin (Zaborski *et al.*, 1997).

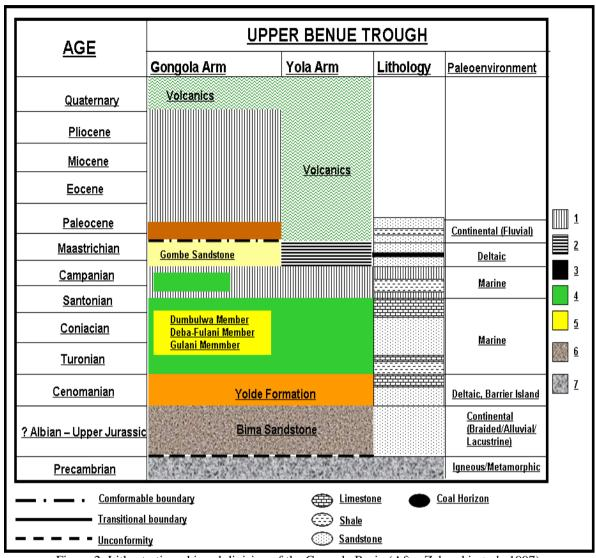


Figure 2: Lithostratigraphic subdivision of the Gongola Basin (After Zaborski et al., 1997)

II. Materials and Methods

Geochemical Analysis

About eight (8) limestone samples were collected at different stratigraphic locations along the sampled successions of the Kanawa Member (Fig. 1). The samples collected during the field work were taken to laboratory for analysis. Geochemical analysis of major oxides was carried out using X- ray fluorescence (XRF) at the Centre for dry Land Agriculture, Bayero University, Kano. The analytical procedure was adopted from...

III. Results and Discussions

Table 1 shows the concentration of some selected major oxides analysis of limestone of the Kanawa Member of Pindiga Formation collected from Ashaka Quarry site for quality assessment. Figures 3 and 4 are distribution of major oxides showing peaks of concentrations, calcium oxide has the overall higher peaks as always been the case, this evident because it is always the dominant element for most limestones composition.

Table 1: Concentration of major oxides of limestone {all oxides are in percentage (%)}

Sample N0.	SiO ₂	Al_2O_3	Fe ₂ O ₃	CaO	MgO	Na ₂ O	MnO	TiO ₂	K ₂ O	SO ₃
L_1S_2	2.77	0.98	1.07	93.82	0.0	0.0	0.51	0.06	0.24	0.17
L_2S_2	12.61	4.99	3.84	73.87	0.8	0.0	0.27	0.57	1.66	0.86
L_3S_2	11.58	3.85	2.47	78.62	0.8	0.0	0.60	0.44	0.60	0.76
L_4S_2	16.01	5.60	4.07	69.63	0.9	0.0	0.25	0.58	1.63	0.85
L_5S_2	12.78	5.22	4.02	73.10	0.8	0.0	0.25	0.56	1.68	1.06
L_6S_2	13.42	5.29	4.24	71.90	0.9	0.0	0.25	0.61	1.83	1.00
L_7S_2	6.67	2.61	2.26	86.52	0.0	0.0	0.44	0.25	0.57	0.39
L_8S_2	7.43	3.56	3.93	81.97	0.7	0.0	0.53	0.28	0.43	0.96

Average	10.40	4.01	3.23	78.67	0.61	0.0	0.38	0.41	1.08	0.75	1
---------	-------	------	------	-------	------	-----	------	------	------	------	---

The facies is massive gray and crystalline in appearance. It is characterized by different chemical composition in (Table 1). SiO_2 range from 2.77 to 16.01% with an average of 10.40%, Al_2O_3 range from 0.98 to 5.60% with an average of 4.01%, Fe_2O_3 range from 1.07 to 4.24% with an average 3.23%, CaO range from 69.63 to 93.82% with an of 78.67%, CaO range from 0.0 to 0.9% with an average of 0.61%, CaO range from 0.0% in all the analyzed samples, CaO range from 0.25 to 0.53% with an average of 0.38%, CaO range from 0.06 to 0.61% with an of 0.41%, CaO range from 0.24 to 1.83% with an average of 1.08% and CaO range from 0.17 to 1.06% with an average of 0.75%.

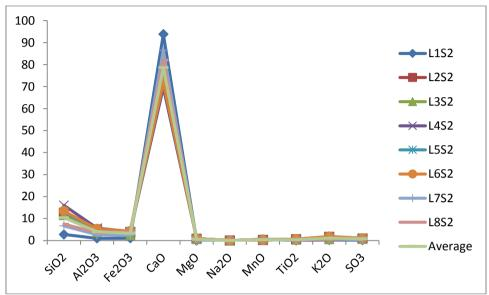


Fig. 3. Plot of concentration of major oxides

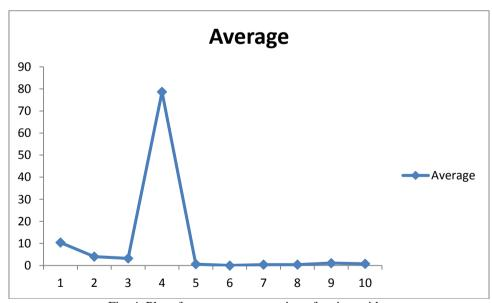


Fig. 4. Plot of average concentration of major oxides

Quality of Limestone of Ashaka Quarry for cement Production

From the chemical composition of limestone in the study area (Table 1), it is evident that for the production of Portland cement, some quantity of clay, sand and iron must be added to compensate for the percentage of silica, alumina, and iron oxides for suitable limestones. According Nouraddine Bouazza *et al.*, (2016) the content of volatile components (K_2O , Na_2O and SO_3) is low in all samples that will not have a meaningful effect on the final quality of the cement produced or on the manufacturing process.

Samples L₁S₂, L₆S₂ and L₈S₂ have the highest concentration of CaO which makes it of great quality (Fig. 3 and 4). Great content of alumina and silica makes it more important for making high strength Portland cement and

can result in the reduction of clay. The overall results showed that CaO is the dominant constituent of the limestone which is due to the fact that is primarily calcite (Pettijohn, 1975) and this support the suitability of limestone for cement production.

MgO has low values which signify purely calcite process. Silica has the highest concentration of non-carbonate detritus as silt, sand and siliceous spicules or chert is maximal. It is an indicator that the Dumbulwa Member of same formation has proximal effect on the limestone. Fe₂O₃ are generally low which suggest a low oxidizing agent effect on the depositional environments and suggest that the pH of the water as well as redox potential of the environment do not favour the precipitation of iron (III) or iron (V) and that the oxides thus leached away (Brand, 1983; Adepoju *et al.*, 2012).

It is also observed that some samples with low lime content relatively have high silica and other variables higher in composition. Al_2O_3 , Fe_2O_3 and significant amount of SiO_2 are dominant amongst the oxides which can be a reflection of the presence of some non- carbonate detritus which can cause contamination. Such values in some facies have been reported by earlier by (Adepoju *et al.*, 2012). Oxides such as CaO, SiO_2 , Al_2O_3 , K_2O and Fe_2O_3 are preferentially enriched (Fig. 3 and 4). High silica content could be probably due to incorporation of highly siliceous shells, continental influx of silica as well as precipitation of SiO_2 from solution.

Production Quality of Ashaka Quarry Limestone

Limestone is an indispensable raw material in the manufacturing industries. Three major factors of chemical ratios should be taken into consideration for cement clinker of appropriate composition; Limestone Saturation Factor (LSF), Silica Ratio (SR) and Alumina Ration (AR). Adepoju *et al.* (2012) stated that the LSF is the most important because it determines the CaO that can be combined in the mix. Limestone and shale are mixed in the ration 4:1 and fired in a rotary kiln to produce clinker, which is responsible for strength in cement. Limestone with 75%- 85% carbonate is suitable, while those that have 35%- 65% carbonate is good for manufacture of Portland cement. Therefore, the geochemical data obtained for limestone of the study area can be said to be of suitable to good quality for the production of cement.

IV. Conclusion

The investigation carried out showed that calcium oxide (CaO) is the dominant element in the analyzed oxides of the limestone facies which is believed to be the primary major constituent and supports the suitability of limestone for cement production. The non- carbonate actors which present in considerable amount also plays certain roles in the production of cement. The analysis finally reveals that the limestone of the Ashaka Quarry is relatively of high grade for the manufacture of cement.

References

- [1]. Adepoju, S. A., Ojo, O. J., and Abu, M. (2012). Chemical Assessment and Industrial Quality of Gongila Limestone, Gongola Basin, Nigeria. World Journal of Applied Science and Technology. 4 (1) 63-70.
- [2]. Brand, U. (1983). Mineralogy and Chemistr of the Lower Pennsylvanian Kendrick fauna. Eastern Kentucky, U.S.A. Diagenetic and Paleoenvironmental analysis. Chemical Geology. 40, 167-181.
- [3]. Allix, P. (1983). Environments mésozoques de le partie nor d-Orientale du Fossé la Bénoué (Nigéria). Stratigraphie, sédimentologie, évolutiongéodynamique. Travaux laboratoire Scienes Taire St. Jérôme Marseille (B) 21 iv + 200 p.
- [4]. Barber, W., Tait, E. A., and Thompson, J. H. (1954). The geology of the Lower Gongola. Annual Report, Geological of Survey Nigeria, 1952-1953, 18-20.
- [5]. Benkhelil, J. (1985). Geological map of part of Upper Benue Valley, 1:100,000 (with explanatory note). Elf Nigeria Ltd, Lagos.
- [6]. Benkelil, J. (1986). Structure et evolution geodynamique du bassin intracontinental de la Benoue (Nigeria). These Doctorate. Etat. Universiae. Nice, 230.
- [7]. Benkhelil, J. (1989). The origin and evolution of the Cretaceous Benue Trough (Nigeria). Journal African Earth Sciences 8, 251-282.
- [8]. Carter, J. D., Barber, W., Tait, E. A. and Jones, G. P. (1963). The geology of parts of Survey, Nigeria 30, 1-99.
- [9]. Falconer, J. D. (1911). The geology and geography of Northern Nigeria. Macmillan, London, U.K.
- [10]. Freeth, S. J. (1990). The Origin of Benue Trough, In: Ofolgbu, Co. (ed). The Benue Trough Structure and Evolution Braunschweig.211-228 pp.
- [11]. Guiraud, M. (1991). Mecanisme de formation du basin cretace sur decrochements multiples delta Haula- Benoue (NE Nigeria). Buletin. Centres Research. Exploration- Production Elf- Aquitame, 15, 11-67.
- [12]. Guiraud, M. (1990a). Mecanisms de formation da basin surdecrochements multiples de la Haute Bénoué (Nigéria): facieset geometric des corps sédimentaires, microtectonique e deformations synsedimentaires. Mémoir
- [13]. Guiraud, M. (1990b). Mecanisme de formation da basin Crétacésurdecrochements. Multiples de la Haute-Bénoué (Nigeria). Bulletin Centres Recherches Exploration Production Elf-Aquitaine 15,11-67.
- [14]. Guiraud, M. (1993).Late Jurassic rifting Early Cretaceous rifting and Late Cretaceous transpressional inversion in the Upper Benue Basin (N.E Nigeria).
- [15]. Jones, B. (1932). The geology of southern Bornu. Annual Report Geological Survey Nigeria, 1931, 9-14.
- [16]. Kogbe, C. A., (1976). Paleogeographic history of Nigeria from Albian times, in: Geology of Nigeria, Kogbe, C. A (ed) University of Ife Press, 237-252.
- [17]. Lea, F. M., (1970). The Chemistry of Cement and concrete. 3rd Edition. London U.K: Edward Arnold Publishers Limited.
- [18]. Noureddine, B., El Mrihi, A., and Maate, A. (2016). Geochmical Assessment of Limestone for cement manufacturing. Procedia Technology, 22, 211-218.

Geochemical Quality Assessment of Limestone of the Kanawa Member of Pindiga Formation ..

- [19]. Obaje, N. G., Olu, O. K, and Petters, S. W. (1999). Biostratigraphic and geochemical controls of hydrocarbon prospects in the Benue Trough and Anambra Basin, Nigeria. NAPE Bull 14: 18-54.
- [20]. Popoff, M. (1988). Du Gondwana and L'Atlantique sud: Connexions du fosse de la Benoue lesbassinsdu nord-est brasilien junqu'a louverture du golfe de Guinee au cretace interieur. Journal African Earth Sciences, 7, 409-431.
- [21]. Popoff, M., Wiedmann, J. and Easz, I. (1988). The Upper Cretaceous Gongola and Pindiga Formation, Northern Nigeria subdivisions, age, Stratigraphic correlation and Paleogeographic implications. Eclogae geological helvetine 79, 343-363.
- [22]. Raeburn, C., and Jones, B. (1934). The Chad Basin: geology and water supply. Bulletin GeologicalSurvey of Nigeria. 15, 1-81.
- [23]. Thompson, J. H. (1958). The geology and hydrology of Gombe, Bauchi Province Records Geological Survey Nigeria, 1956, 46-65.
- [24]. Zaborski, P. M.P. (1998). A review of the Cretaceous system in Nigeria. African Geoscience Review.
- [25]. Zaborski, PM.P. Ugodulunwa, F., Idornigie, A., Nnabo, P. and Ibe, K. (1997). Stratigraphy and Structure of the Cretaceous Gongola Basin, Northeastern Nigeria. Bulletin in Centres Researches Exploration Production Elf-Aquitaine 21, 153-185.

Y. B. Mohammed, et. al. "Geochemical Quality Assessment of Limestone of the Kanawa Member of Pindiga Formation exposed at Ashaka Quarry, Gongola Basin, NE Nigeria." *IOSR Journal of Applied Geology and Geophysics (IOSR-JAGG)*, 11(2), 2023, pp. 42-48.